
SEPTEMBER 2007

Los Medanos College

Contra Costa Community College District

2007 Facilities Master Plan



tBP/Architecture



— ii –



Los Medanos College 2007 Facilities Master Plan

LIST OF PARTICIPANTS

Planning Committee

Peter Garcia, *President* Daniel Henry, *Vice President* Richard Livingston, *Senior Dean of Instruction* Gail Newman, *Senior Dean of Student Services* Barbara Austin, *Academic Senate Representative* Erich Holtmann, *Academic Senate President, 2005-2007* Linda Kohler, *Classified Senate President* Cam Perrotta, *Project Manager, Facilities and Maintenance* Jim Taylor, Manager, *Facilities and Maintenance* Sandi Schmidt, *Office of Instruction, Classified Staff* Bruce Cutler, *Business Director* Ramon Coria, *Associated Students President, 2006-2007*

Master Planning Team

Architecture and Planning tBP / Architecture Landscape Planning SWA Group



i

Los Medanos College 2007 Facilities Master Plan

— ii -

Table Of Contents

Letter from the President	iv
College Vision, Mission & Core Values	V
Introduction	ix
Purpose	ix
Planning Process	ix
Document Organization	xi
5	
	1
RECOMMENDATIONS	1
Master Plan Project Goals	ן ר
Master Plan Recommendations	2
Facilities Master Plan	3
Master Plan Projects	4
New Construction	4
Complex Renovation	12
Site Improvements	34
Phasing Plan	46
PLANNING DATA	51
Enrollment and WSCH Forecasts	52

EXISTING ANALYSIS	55
Existing Campus	56
Existing Campus Circulation	58
Existing Campus Zoning	60
Existing Complex Zoning / Circulation	62
APPENDIX	65
Planning Development	65
Options 1-4	66
Options 5, 6, 7a & 7b	68

Sur	port	ina	Docur	nents
		- S	Dooul	

Complex Option

Los Medanos College Facilities Master Plan 2001

•	Projected Space Needs
	Los Medanos College
•	Recommendations
	Pittsburg Campus
	Brentwood Campus

70

iii

I want to congratulate the Los Medanos College community, students, classified staff, faculty, managers, and their respective constituent leaders for completing this plan in a timely, efficient and collegial manner. This Facilities Master Plan, a part of Los Medanos College's overall Educational Master Planning efforts, marks a new milestone in Los Medanos College's planning and decision making abilities. The college's ability to marshal its research and governance resources with the guidance of tBP's architectural expertise is evidence of our increasing familiarity and comfort with planning.

The timing of this plan coincides with Governor Schwarzenegger's recent Executive Order encouraging community colleges to plan and build environmentally responsible facilities using the LEED [®] Green Building Rating System[™]. It is our hope that Los Medanos College and the entire Contra Costa Community College District will find these plans to be precursory to a period of unparalleled commitment to providing both environmentally-friendly and student focused facilities that promote learning and success.

The long term (ten year) view of the college taken in this plan will allow us to thoughtfully and strategically address our most significant facilities challenges and opportunities. The ongoing test will be our lived commitment to implementing this plan while constantly modifying it as needed to keep it central and relevant to the needs of our students.

Geter Harcin

Peter Garcia, September 2007

– iv –

VISION

Los Medanos College provides the premier educational opportunity for East County residents, where learning matters most.

MISSION

Los Medanos College is a public community college that provides quality educational opportunities for those within the changing and diverse communities it serves. By focusing on student learning and success as our first priorities, we aim to help students build their abilities and competencies as life-long learners. We create educational excellence through continually assessing our students' learning and our performance as an institution. To that end, we commit our resources and design our policies and procedures to support this mission.

VALUES

Values remind us of what matters most. Los Medanos is an educational community that cares deeply about learning, collaboration, effective communication and engagement with our surrounding community.

Learning

Student learning and student success are the focal points of our college. We strive to create a dynamic environment that encourages life-long engagement with academic and societal challenges. We value the importance of critical thinking, effective communication, ethical behavior and diversity. We engage in on-going assessment to measure and improve student achievement and institutional effectiveness.

Collaboration

While we value the contributions of the individual, most of our endeavors require collaboration, communication and cooperation. It is in working together that we spark creative and innovative approaches, build on each other's ideas, and give mutual support. It is in collaboration that we learn to value multiple perspectives and resolve conflict in constructive ways.

Communication

Communicating clearly and effectively is critical to both student success and organizational effectiveness. We want our students to read critically and write clearly. We also want them to compose oral presentations that demonstrate poise, competence, and an understanding of new technologies. We want an organization that has clear decision-making processes that embody these same competencies and expresses them in consistent, unambiguous policies and procedures.

Engagement

Our mission is to provide educational opportunities for the people that live in our surrounding communities. We must be responsive to changing needs and seek partnerships that promote the well-being of our diverse and growing communities. v

Los Medanos College 2007 Facilities Master Plan

— vi -

Introduction

PURPOSE

The purpose of the 2007 Facilities Master Plan for Los Medanos College is to provide a guide to future campus development. It integrates current building projects on campus with a vision for future building and site projects. Through a series of graphics and written descriptions, this Master Plan works to inspire and inform future decisions at Los Medanos College.

The Planning Committee had much to consider throughout the Master Planning process. The implementation of the 2001 Facilities Master Plan is well underway with the construction of the new Library, Math and Science facilities. The face of Los Medanos College is transforming and creating a welcoming gateway to the campus with pedestrian friendly outdoor plazas flanked by two new landmark buildings; the Library and the Science building. In addition, the committee carefully addressed the needs funded through Measure A, passed by Contra Costa voters in 2006. Integrating the changing face of the campus, the bond measure benefits, with strong planning principles created exciting opportunities for the future of the College.

A Master Plan is a conceptual document meant to be revisited. It defines a series of goals and criteria meant to guide the incremental response over time to LMC's changing needs. The plan identifies the location of future facilities, the modernization of the existing complex and indicates site improvements throughout the campus. The 2007 Facilities Master Plan charts a future course which is sympathetic to the past and conducive to the future

PLANNING PROCESS

The planning process for Los Medanos College was a highly participatory one involving the many constituencies of the College. The Planning Team worked closely with a designated Planning Committee which included faculty, classified staff, administrators and students. A series of interactive meetings were held to review the analysis of existing conditions, evaluate a series of options and make decisions that led to the development of the 2007 Facilities Master Plan. In addition, presentations were held with the larger college community in order to provide opportunity for input and broaden the plan's perspective. The interactive planning process allowed for effective participation of numerous college stakeholders and led to recommendations that will be supported by the entire college community.

Schedule

LOS MEDANOS COLLEGE																																				
Facilities Master Plan	2007																																			
Project Timeline	JANU.	ARY				FEBRI	JARY		MA	RCH			APRIL					MAY			J	JUNE			JU	LY				AUG	UST			SEPTEN	/IBER	
	2	9	16	23	30	5	12	19	26	5 1	2 19	26	2	9	16	23	30	7	14	21	28	4	11	18	25	2	9	16 2	23 :	30	6 13	20	27	2	9	16
TRATEGIC REVIEW/ED PLAN ANALYS	IS																																			
Define project scope and develop timeline																																				
Collect & review all planning information																																				
Meet with Educational Master Planning Teams																																				
Analyze educational planning data						1																														
Develop Space Program for Master Plan																																				
COMMITTEE MEETING (Feb 7)											-																									
- Review Process and Schedule																																				
- Define Project Goals																																				
- Review Ed Plan Findings											-																									-
TE AND FACILITIES ANALYSIS																											1									+
Analyze existing sites and facilities											-																		-						+	-
Visit sites & meet with key personnel																																				-
COMMITTEE MEETING (Feb 7)						ė l		-+															+					-	-						-	+
- Review and Validate Analysis	1					-		-+							\vdash						-+	-+	-+				-	-	-						-	+
- Review and Validate Analysis - Define Key Planning Issues	1	-						\rightarrow							-													-	-							+
																													-						-	+
- Review Space Program for Master Plan						_																-					+	+	+-	-	-		-		\rightarrow	\rightarrow
						_	_			_	-																-	-	+	_	-				+	+
Develop Planning Options																																			-+	-+
Develop Evaluation Criteria		-				_				_	-									_						_	-	_	-		-				\rightarrow	\rightarrow
COMMITTEE MEETING (Mar 1)										_												_		_	_										\rightarrow	
- Review & Evaluate Options									_																										\rightarrow	\rightarrow
Revise Options																																				
COMMITTEE MEETING (Mar 15)																																			_	
- Select Preferred Option																																				
- Discuss Preliminary Sequencing																																				
COMMITTEE MEETING (Mar 27)																																				
Develop Options																																				
COLLEGE PRESENTATION (Apr 9)														$\overrightarrow{\mathbf{x}}$																						
- Share Analysis and Preferred Options														~																						
OLUTION DEVELOPMENT																		ĺ		ĺ																-
Develop Master Plan Recommendations																		i	Í	İ							1									+
Develop Draft Design Guidelines																																				-
Identify Primary and Secondary Effects																																			-	-
COMMITTEE MEETING (May 2)																																				
- Review Master Plan Recommendations																																			+	-+
- Discuss Project Linkages & Priorities									_													-			-				+	_					-	+
Develop Strategies for Maximizing State Funding						-					-									-					_			-	-	_	-					-
Develop Strategies for Maximizing State Funding Develop Preliminary Project Budgets																									_					_	-				+	+
										_	-									-							-	-	+	_	-				+	\rightarrow
Develop Phasing and Implementation Plans						_				-	-													_			-	-	-		-				\rightarrow	\rightarrow
COMMITTEE MEETING (May 16)										_																_	_	_	-		-				\rightarrow	_
- Review Recommendations								-+		_	_												-+		_	_	_	_	_		-				\rightarrow	+
- Review Design Guidelines							_			_																		-	_							\rightarrow
- Review Phasing Plans		<u> </u>																										_	_		-				_	\rightarrow
Develop Recommendations	1																																	_	\rightarrow	\rightarrow
OCUMENTATION & FINAL APPROVAL	s																																		\perp	\rightarrow
Prepare Draft Report																																				
College Review of Draft Report																																				
Prepare Final Report																																				
BOARD PRESENTATION																																				≁

Document Organization

The Master Plan is a planning document that is organized into four sections.

RECOMMENDATIONS

The Master Plan Recommendations section is the pivotal section of the document. Proposed projects, both facility and site related, are identified and described.

- Master Plan Project Goals
- Master Plan Overview
- Facilities Master Plan
- Master Plan Projects
 New Construction
 Complex Renovation
 Site Improvements
- Phasing Plan

PLANNING DATA

This section expands on the College's 2007 Educational Master Plan and unit planning documents. This information informed decisions as to sizing and phasing of facilities.

EXISTING ANALYSIS

The Existing Analysis section consists of a comprehensive site analysis, including the facilities, the landscape and vehicular and pedestrian circulation. Responses and comments from the Planning Committee are included.

- Existing Campus
- Existing Campus Circulation
- Existing Campus Zoning
- Existing Complex Zoning / Circulation

APPENDIX

This section includes illustrations and discussion of the options that were reviewed and evaluated during the planning process. It serves as a record of the creative process.


ix

Los Medanos College 2007 Facilities Master Plan

— x –

1

Facilities Master Plan



The 2007 Facilities Master Plan for Los Medanos College is an update to the college's 2001 Master Plan, which is currently nearing completion.

This Facilities Master Plan presents a model that meets the needs for the college's projected enrollment for the year 2017. The goals for the Master Plan were developed by the Planning Committee at the start of the planning process and took into account the goals from the 2001 Master Plan.

2001 PROJECT GOALS - Completed

- Expand Instructional Space
- Improve the visual image of the College
- Create a welcoming "front door" to the campus
- Locate footprints for future planned facilities
- Develop campus / community relations

2001 PROJECT GOALS - Ongoing

- Consolidate and expand student services
- Create more unprogrammed space for students

2007 PROJECT GOALS

- Consolidate and expand student services (from 2001)
- Create more unprogrammed space for students (from 2001)
- Improve campus flow and wayfinding
- Promote campus integration (between new and old)
- Create an identifiable entry to the College Complex
- Re-engineer/eliminate non-functional space
- Eliminate portable facilities
- Identify permanent locations for all campus functions
- Locate future facilities & functions (including a Student Union & Health Center)
- Develop PE/Athletic facilities
- Develop staff lounge/work rooms & resource center
- Consider a large event/performance space
- Restore aesthetics where needed
- Determine effective use of all land areas
- Develop environmentally friendly plans

Recommendations

The Facilities Master Plan drawings for Los Medanos College present an overall picture of the future developed campus and includes new construction, renovation and site improvement projects. While projects in the plans appear specific, the forms are conceptual sketches which highlight the location and purpose of improvements.

The Facilities Master Plan Recommendations follow the guiding principles that were established during the planning process:

- · Develop the campus to tate standards.
- · Maximize existing "functional" space.
- Eliminate "non-functional" space.
- · Right-size proposed new facilities.
- · Position the College to maximize potential state funding.

Throughout the planning process, the project goals were expanded and incorporated into the Master Plan. They served as the foundation for the following major highlights of the Facilities Master Plan as follows.

1. INTEGRATE LMC'S FRONT DOOR AESTHETIC THROUGHOUT THE CAMPUS

With the construction of the new Library, Science and Math buildings on campus, the college has created a welcoming "front door" to the college. A recommendation of this Master Plan is to carry that new image throughout the entire campus, through the use of new building materials and landscaping. Landscaping is extended throughout the campus, with a series of plazas and quads linking the new buildings to the existing College Complex.

2. ESTABLISH AND ENERGIZE STUDENT SUPPORT SERVICE FACILITIES

The Master Plan recommends several new facilities and site improvement projects that will energize the student experience on campus. A new Student Activities Center will house a student union, new food service and bookstore facilities. An expanded and remodeled Student Services Center will be created at the entrance of the existing complex. The addition of a P.E./Fitness Complex will activate the eastern portion of campus, and create a focus on health for the college and community. It will bring opportunities for student interaction and program expansion.

3. IMPROVE AND CREATE OPPORTUNITIES FOR FORMAL AND INFORMAL LEARNING ENVIRONMENTS

Learning takes place both inside and outside of the classroom. The Facilities Master Plan supports this concept through the careful creation of indoor and outdoor space designed to foster shared activity and dialogue and to support communities of learning. New learning environments are created within the College Complex and in a series of outdoor quads and gathering spaces. Each outdoor area can be maximized for a variety of student activities and shared department usage.

4. DEVELOP RECREATIONAL FACILITIES TO WELCOME THE COMMUNITY

Los Medanos College has focused on the creation of a P.E./Fitness Complex that will welcome and encourage community participation at the college. In addition to the Fitness Complex, this Master Plan considers the development of a future Performing Arts Center.



Los Medanos College 2007 Facilities Master Plan

tBP/Architecture

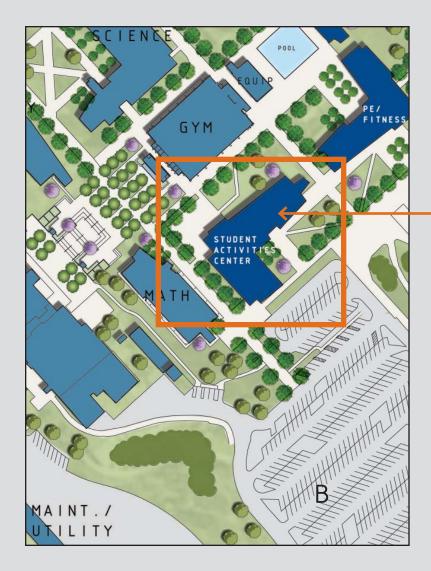


The recommendations for new construction projects are included in the following pages. New construction is often accompanied by site improvement projects, which are detailed later in this section.

FUTURE NEW CONSTRUCTION Student Activities Center P.E. / Fitness Complex Performing Arts Center



Recommendations



STUDENT ACTIVITIES CENTER

A new Student Activities Center is recommended to house a Student Union / Food Service / Bookstore facility.

The building will be developed in a central location off of the main quad at the core of campus. The building will serve as a bridge between the athletics zone and the new Math facility and existing complex.

The Student Union and Food Service will have indoor and outdoor gathering and dining areas, which open onto a large plaza connected to the main quad. Informal groups of canopy and flowering trees in the lawn will provide inviting outdoor green spaces. Patio seating under a grove of flowering trees provides for outdoor socializing, dining and informal gathering spaces. The Bookstore will move from its current location in the complex into a larger space in the new facility.

On the parking side of the facility, a large entry plaza welcomes students and visitors to the campus. A sculpture or fountain will be located in the center of the plaza as a focal point.

The new facility will contribute to the dynamic new core of the campus while serving as a gateway entry from the large parking lot at Lot B.





P.E. / FITNESS COMPLEX

The P.E. Fitness Complex addresses three of the Facilities Master Plan goals:

- To develop P.E./Athletics facilities
- To eliminate portable facilities
- To develop campus / community relations

The current P.E. facilities are partially located in deteriorating portables. It is recommended that these be replaced with a new facility adjacent to the pool and main fields. The existing tennis courts are in need of major reconstruction and are recommended to be relocated adjacent to the new support facilities. In addition, to construct the new Student Union/Food Service/Bookstore the practice fields will need to be relocated as indicated here at the north of campus.

This project address the needs of the P.E./Athletics program for an athletic training facility which will support the college while creating opportunities to engage the community.

The new facility will have expanded lockers, classrooms and a fitness center. A large plaza is located at the main entry as a gathering space for team events. Complimentary to the Student Union plaza, the P.E. plaza will serve as a gathering and arrival space in the same design vocabulary.

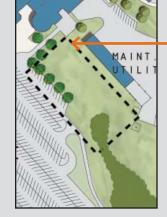


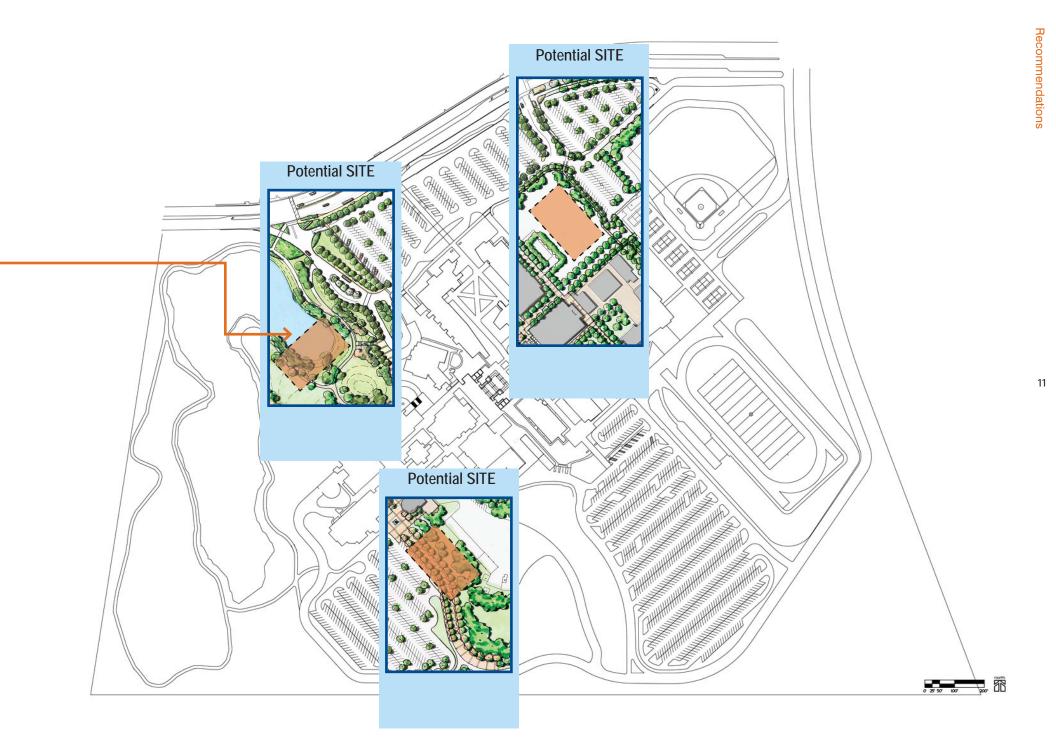





PERFORMING ARTS CENTER

Throughout the master planning process the Planning Committee considered the possibility of developing a future Performing Arts Center. Rather than select one site, several possible future sites were identified, as potential future locations.





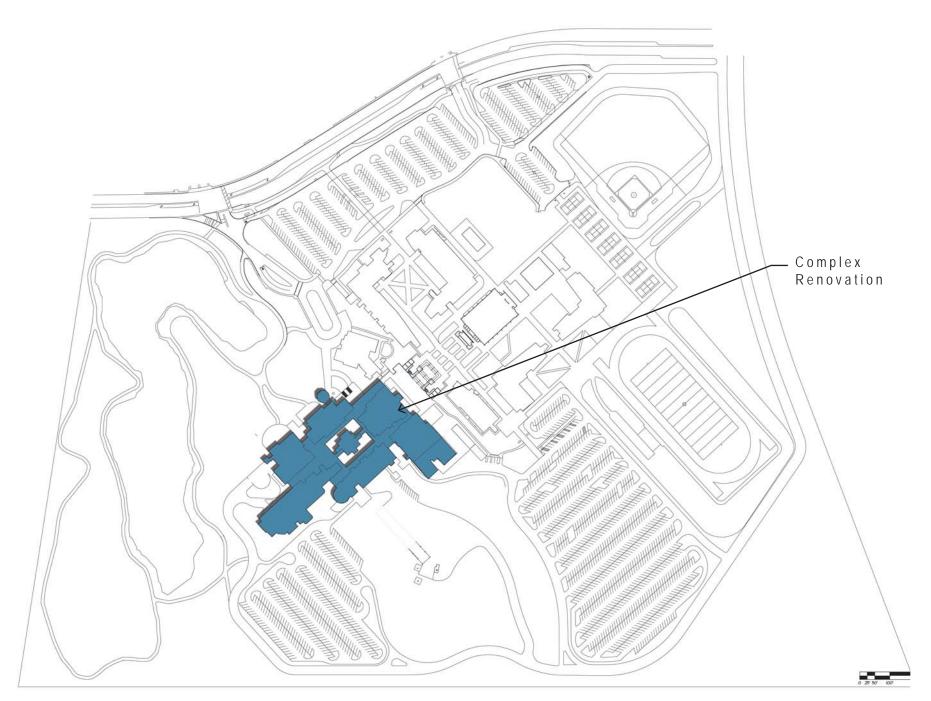


COMPLEX RENOVATION

A series of renovations are recommended to take place in the existing College Complex in order to address programmatic needs, improve aesthetics and create a visual tie between the existing facilities and the newly constructed facilities. The projects highlighted in this section include:

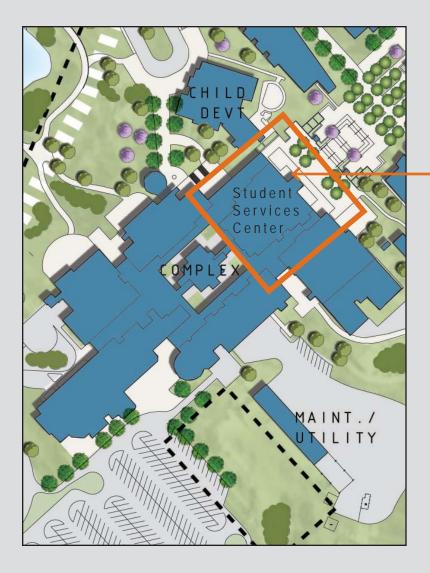
Student Services Center 3rd and 4th floor renovations Instructional Space Improvements 2nd floor renovations Complex Entries Building Exterior Circulation Spaces Gathering Spaces

Los Medanos College 2007 Facilities Master Plan



2007 FACILITIES MASTER PLAN - Complex Renovation

Recommendations

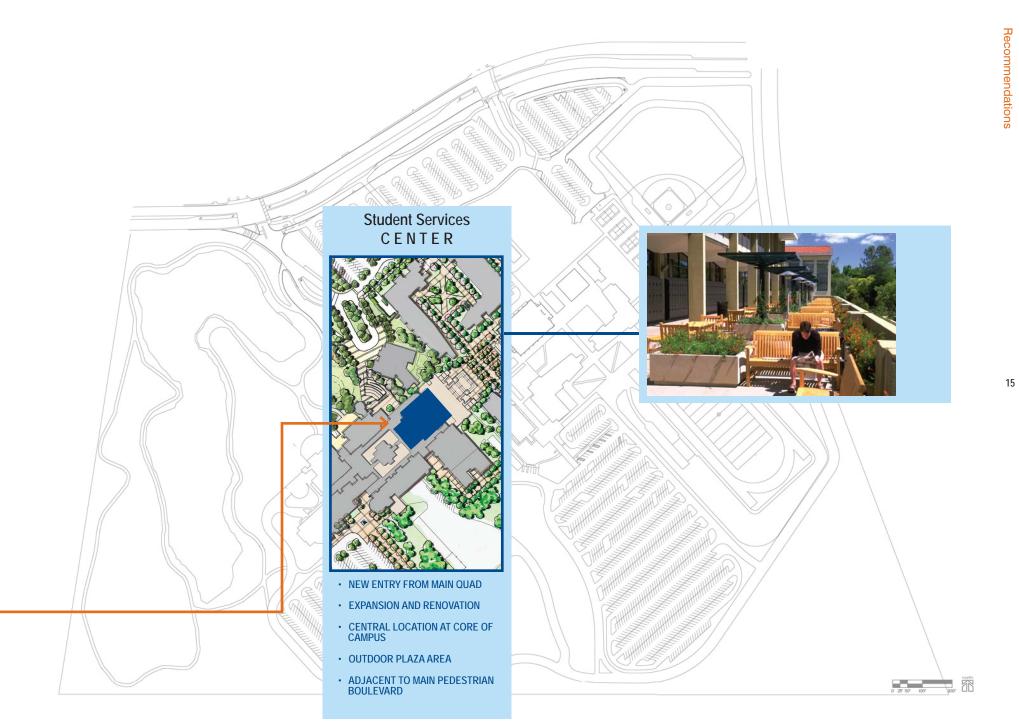


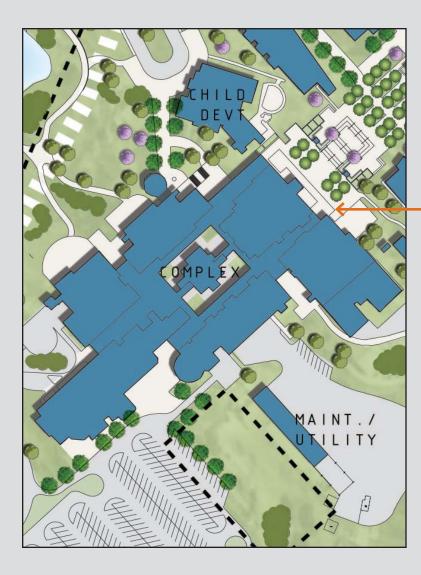
STUDENT SERVICES CENTER

In order to address the ongoing goal from the 2001 Facilities Master Plan to "consolidate and expand student services", a new Student Services Center is proposed for Los Medanos College. The new Student Services Center will be located directly off the main quad, in a highly accessible location on the eastern edge of the existing College Complex.

The Student Services Center will transform this edge of the existing complex, and welcome students with a new expanded lobby. The renovation will include a two-story area of the complex that will be connected with an internal circulation element. The integrated Center will improve student's access to services and assist in creating a more coordinated and cohesive environment. The Center will include the following functions:

Admissions and Records Financial Aid Counseling Career/Transfer EOPS DSPS



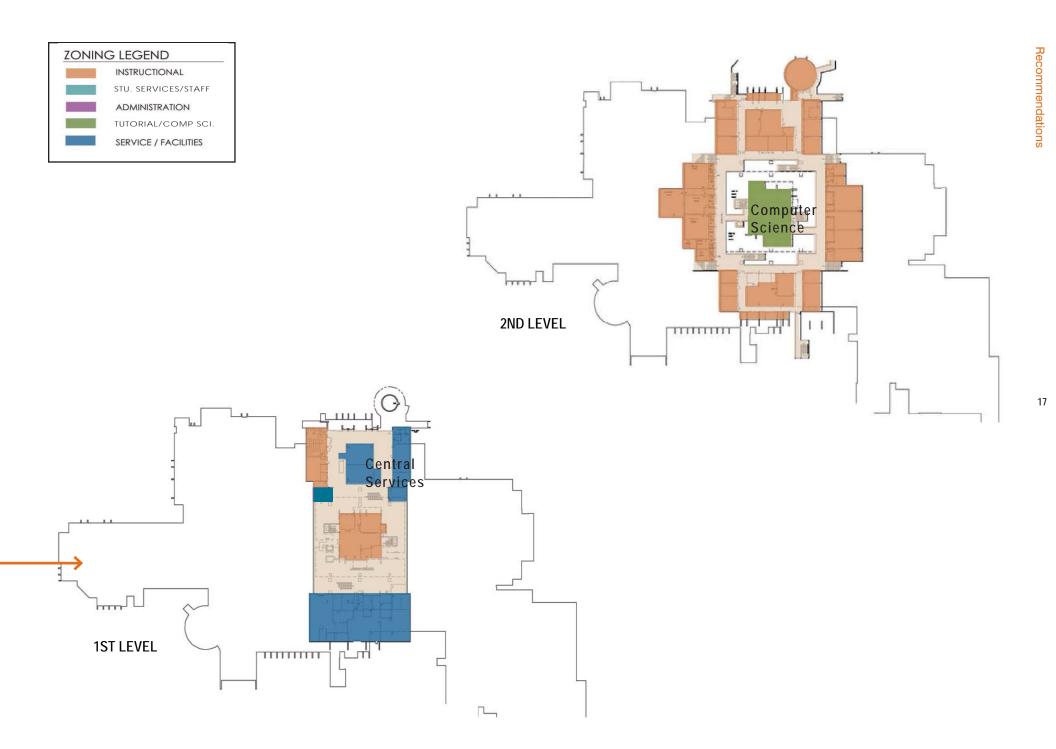


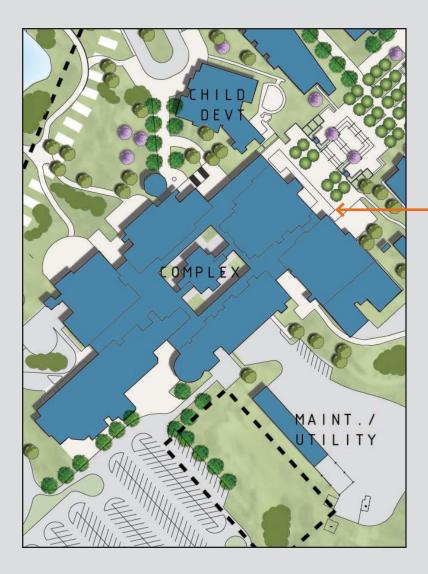
1ST AND 2ND FLOOR 1st Floor

As additional instructional space is added to the campus, the majority of classrooms will relocate from their current first floor locations. The first floor of the complex will become a more centralized location for a number of Central Services functions. These functions are currently located on the third floor and will move to this first floor location to take advantage of existing service access.

2nd Floor

A number of functions on the second floor of the core building are planned to move to newly constructed facilities. The second floor of the building will be renovated into new computer labs to support a variety of instructional programs. Space will then become available for swing space while renovations take place in the college complex. Ultimately the second floor will be renovated and reconfigured to address the instructional needs of the programs to be housed there.





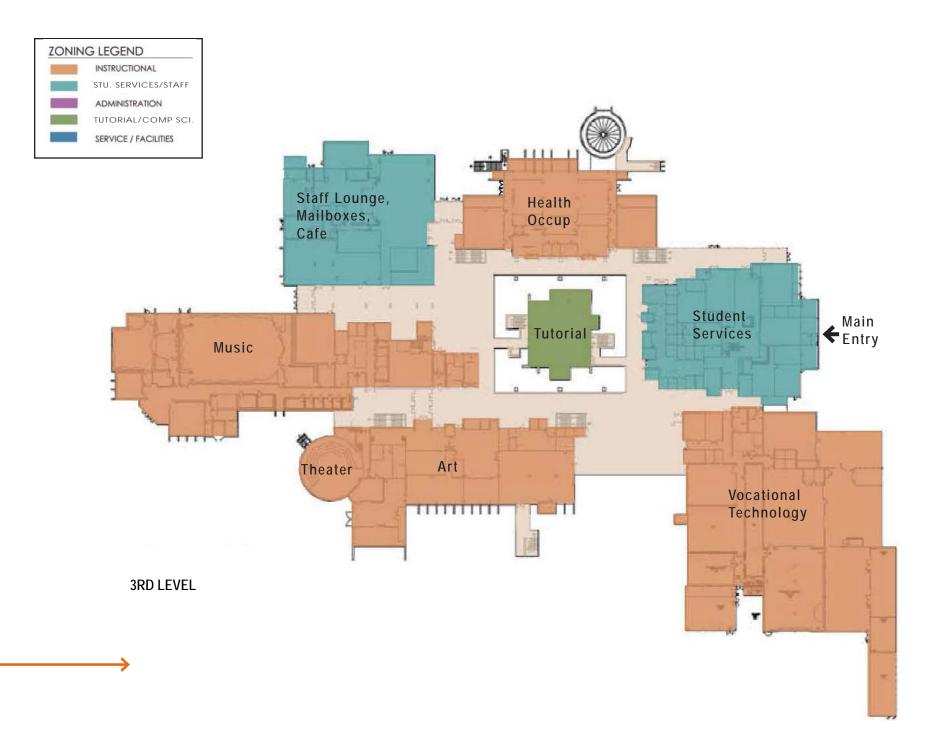
3RD FLOOR

The third floor is the main floor of the College Complex and ties directly to the central quad with a new expanded entry and a developed outdoor plaza. This floor is the largest floor of the complex and experiences the highest level of pedestrian traffic.

The eastern edge of the 3rd floor will be renovated to create an expanded Student Services Center to welcome students and provide access to services in one centralized location. A new lobby will be constructed to increase visibility to the Center as well as create a welcoming entry to the entire College Complex.

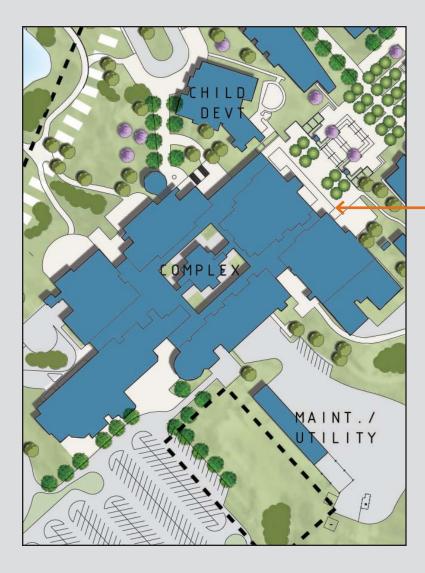
The core of the 3rd floor will be renovated to provide tutorial support spaces. This centralized location for the coordination of tutorial services will benefit all areas of the college.

Following the construction of the Student Union/ Food Service/Bookstore, the northwest corner of the complex will be vacated. This area will be reconstructed to house staff lounges, mailboxes, a work/copy room, and a small cafe. This will create opportunities to improve collaboration among the faculty and students.



20 -

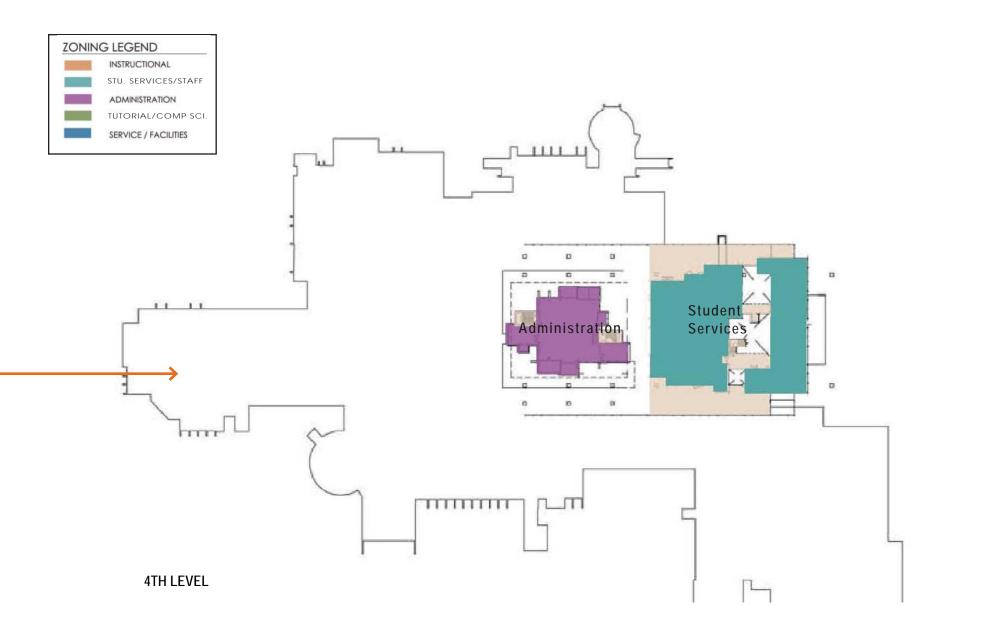
Complex Renovation

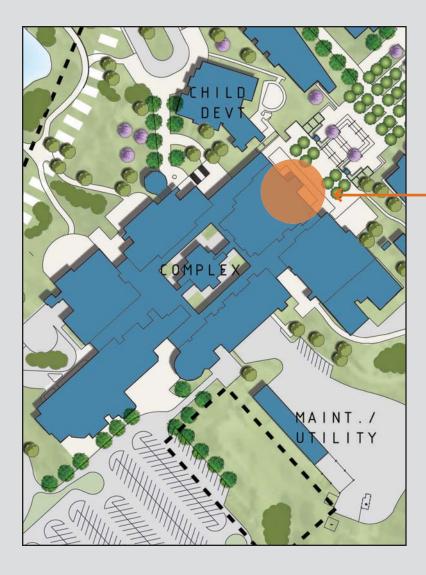


4TH FLOOR

The fourth floor will include the upper level of the Student Services Center through interior vertical circulation elements.

The fourth floor of the core building will house administrative functions that are currently located on the third floor and in the Office of Instruction. The area is not large enough to accommodate the total amount of space required, so additional locations for some administrative functions need to be identified.




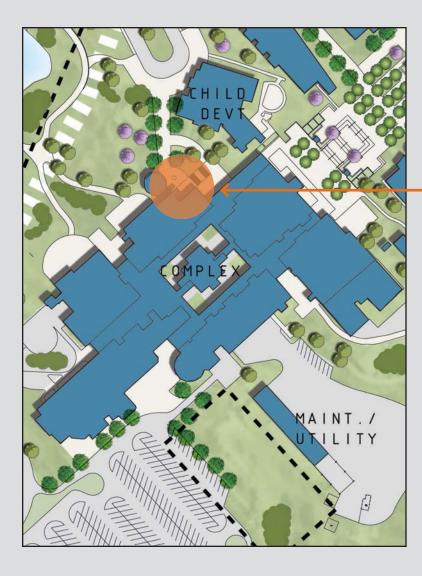


COMPLEX ENTRIES

ENTRY at Student Service Center

Prominently located off the new main quad, this main entrance to the complex will serve as a bridge between the new facilities and the existing College Complex. A new facade will be added to the complex as part of the Student Services Center project, and the architectural languaging and materials will reference the new Library, Science and Math buildings.





COMPLEX ENTRIES

ENTRY at Planetarium

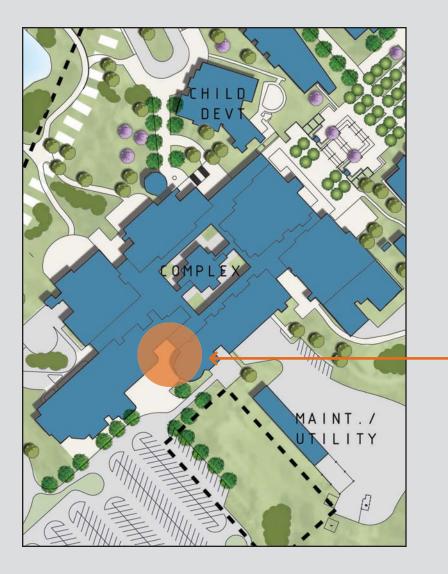
The Planetarium Entry is a heavily used pedestrian pathway to the College Complex. It begins at the Child Development Center drop-off, includes a winding walkway and concludes at the existing understated entry doors. The Master Plan includes a series of recommendations to support pedestrian wayfinding and create a more inviting entrance to the College Complex. New signage, glazing, and overhangs will be incorporated to provide ease in orientation, highlight the entry as well as coordinate with the new campus facilities.



AFTER

COMPLEX ENTRIES - ENTRY AT PLANETARIUM


Complex Renovation



COMPLEX ENTRIES

ENTRY at SOUTH PARKING

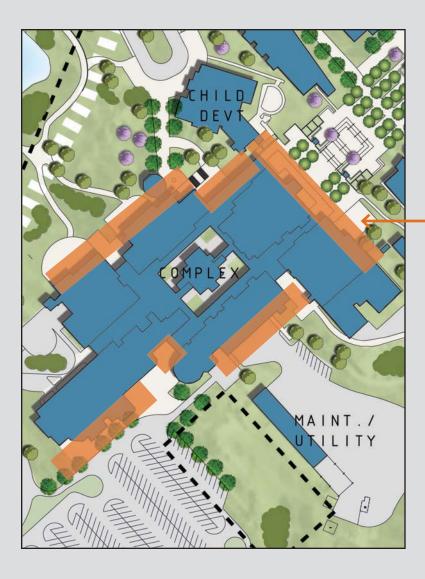
This entrance is the main point of entry from all southern parking lots. A goal of the master planning process was to create identifiable entries to the complex. This major entry point will be highlighted with new glazing, overhangs, seating, landscape treatment and a prominent focal feature such as a fountain or sculpture.



COMPLEX ENTRIES - ENTRY AT SOUTH PARKING

BEFORE

Complex Renovation

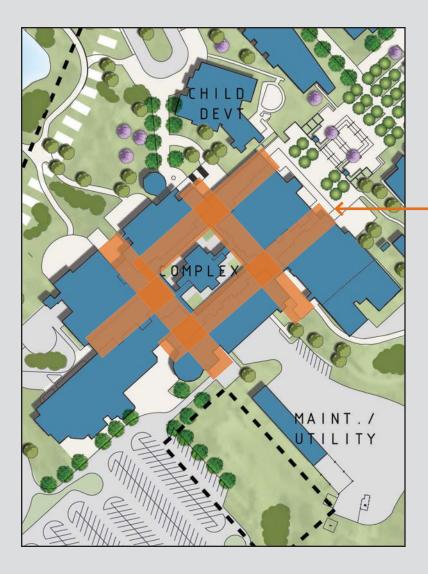


BUILDING EXTERIOR

To modernize and repair the existing complex it is recommended that the building exterior be improved where appropriate. New glazing, window frames and doors are recommended to improve energy efficiency while unifying the campus aesthetic. The new exterior will match the Library, Science and Math buildings in material and design. New landscape treatment is recommended in order to soften the exterior and carry through landscape elements from the newly constructed areas of campus.



Complex Renovation



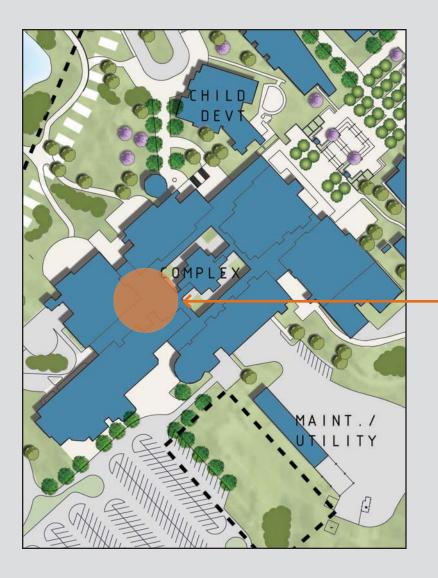
CIRCULATION

It is recommended that a series of improvements be phased in to upgrade the interior of the existing complex. The first phase will include new signage to improve wayfinding throughout the complex as well as add color to the interior.

Additional phases will include new lighting, ceiling treatments and the introduction of greenery to soften the harsh interior and activate spaces. The addition of gravel and bamboo to the core planters is recommended to transform the interior ambience and bring the natural outdoors into the interior space.



Complex Renovation



GATHERING SPACE

It is recommended that the existing student and staff gathering area be renovated as a study lounge to support faculty-student interaction. The proximity to the new cafe and staff lounge will support this area as a strong interactive space. Flexible seating, soft lighting, color and greenery will make the space friendly and encourage a dynamic learning environment.



AFTER

GATHERING SPACE

34 -

Site Improvements



The Facilities Master Plan includes a variety of recommended site improvements to accompany the new construction and renovation projects and to tie the campus together.

SITE IMPROVEMENTS Campus Edges Pedestrian Boulevard Lake Terrace

Connector Road

Los Medanos College 2007 Facilities Master Plan



2007 FACILITIES MASTER PLAN - Site Improvements

Site Improvements





CAMPUS EDGE AT LELAND ROAD

The landscape along the northern edge of the campus will become a welcoming green edge with new landmark signs for the college. This will improve the identity of the college within the surrounding community. Two formal rows of trees clearly delineate the edge of Leland Road and create a pleasant path for pedestrians.



Site Improvements



PEDESTRIAN BOULEVARD

A main pedestrian boulevard is recommended to connect the campus in a north-south direction providing a prominent pathway, while connecting the two regions of parking to the center of campus. This wide pathway will become the main boulevard for north-south pedestrian traffic on campus.

The boulevard sources from the campus edge at Leland Road, and creates a visual connection through the college for the community. The boulevard leads directly into the Library/Science Entry Quad, and introduces the visitor to the campus. From there the boulevard opens into the central quad at the core of the campus. This area serves as the pivot point on the campus, with access to the new facilities, the existing complex with the new Student Services Center.

It is recommended that the pedestrian boulevard be carried through the campus to link to parking lot B, where new solar panels are to be located. An entry plaza will mark the south entry and serve users who park on this side of campus. A sculpture in the center of the entry plaza will clearly identify the access point for this side of the college.

The boulevard will be accented with a double row of canopy trees to create a signature landscape, provide natural shade, as well as to highlight a prominent vista in each direction.



- 40

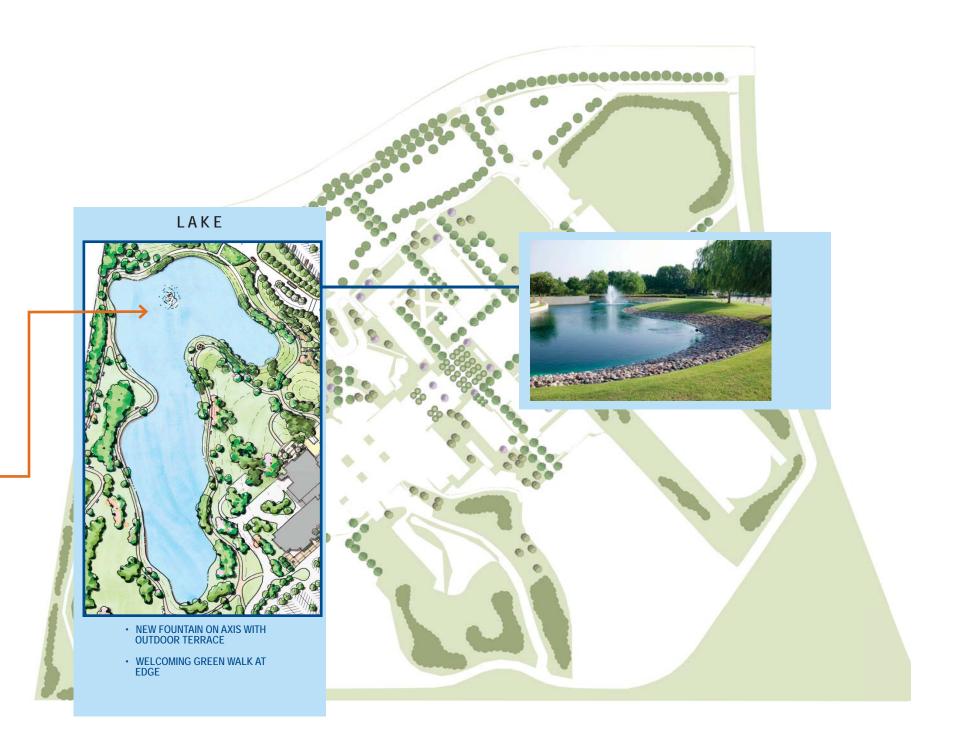
Site Improvements



LAKE

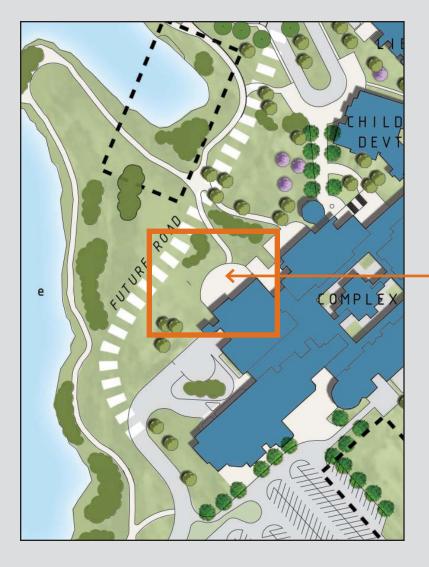
The lake is a wonderful aspect of the college campus. Recommendations for improvement are included so as to take advantage of this area and create links to other areas of the campus.

The lake area will serve as a casual parkscape setting. The landscape along the edge of the lake will become a welcoming green walk. Green open space and rolling landscape will move through the surrounding areas such as the Child Development plaza, the plaza at the Planetarium and the new terrace. The lake area will become an informal outdoor space for students, faculty and staff and will have visual ties and the new pedestrian paths. A new fountain on axis with the terrace will highlight the college from the main road, and provide a visual focal point from the terrace.



42 -

Site Improvements



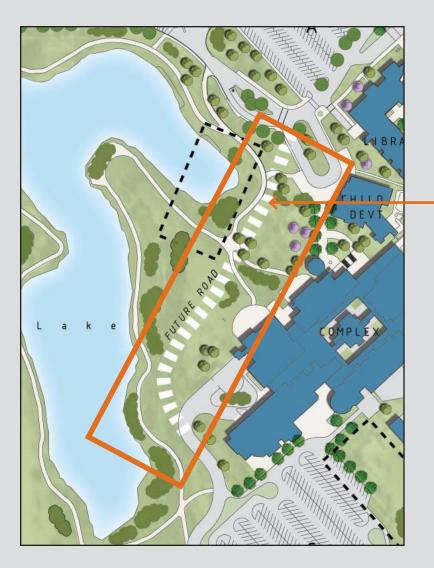
TERRACE

It is recommended that the existing terrace at the lake be extended and renovated to create a pleasant outdoor dining and lounge environment. This location is directly adjacent to the new staff lounge on the third floor and will serve as a natural connection from the interior to the exterior. A new paving surface, dining tables and shade structures will complete the space.

The terrace will also be surrounded by informal flowering and canopy trees and will have a direct view to the open lawn and the lake. The shade from the canopy trees will help contribute to a comfortable outdoor area for faculty and staff.



Site Improvements



CONNECTOR ROAD

It is recommended that the college consider the development of a connector road sometime in the future. This will complete the existing perimeter road and create a loop that will improve traffic patterns, as well as provide ease in arriving and departing the campus.



Phasing Plan

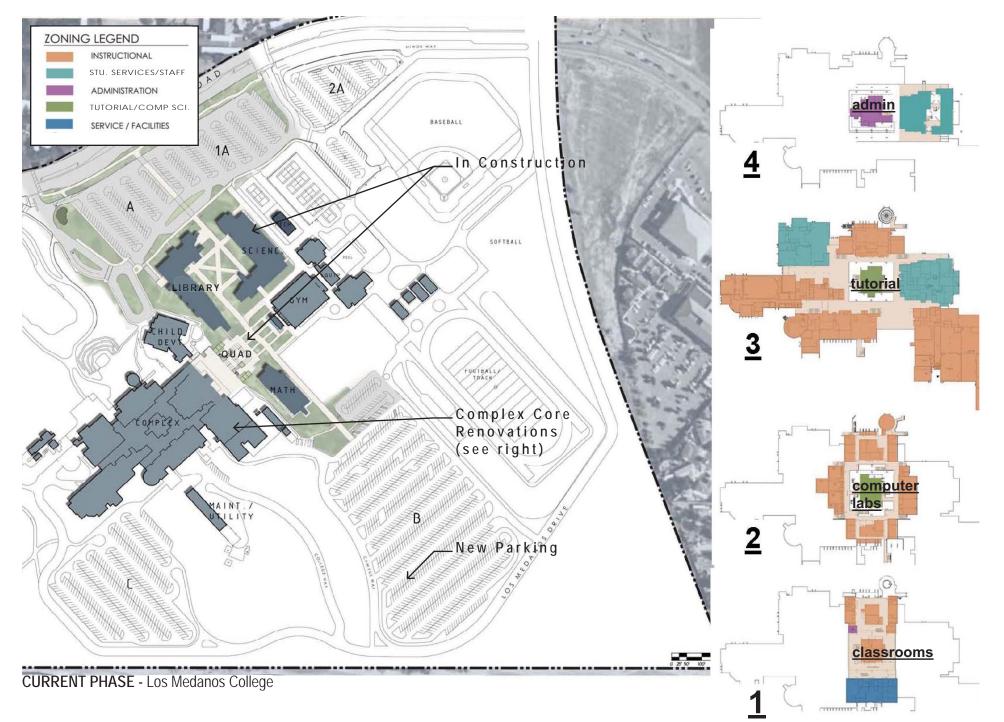


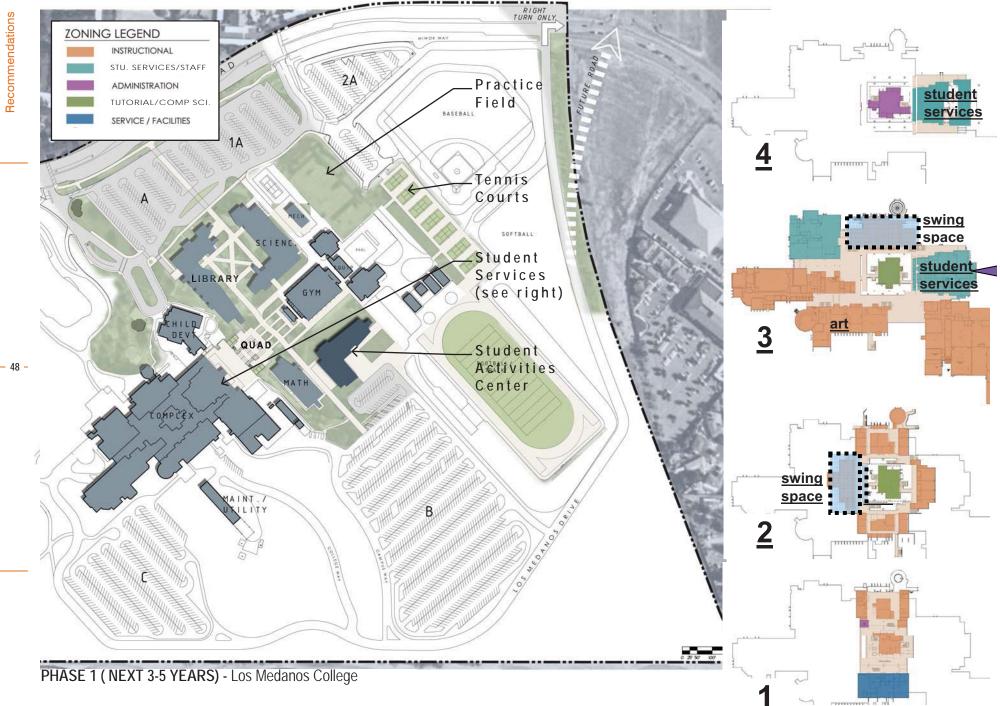
The Facilities Master Plan for Los Medanos College will be implemented in a series of phases. The phasing will be based on the logical sequencing of projects in order to address the priority needs of the College and to house all college uses on site. Considerations for potential State funding as well as providing swing space have been incorporated.

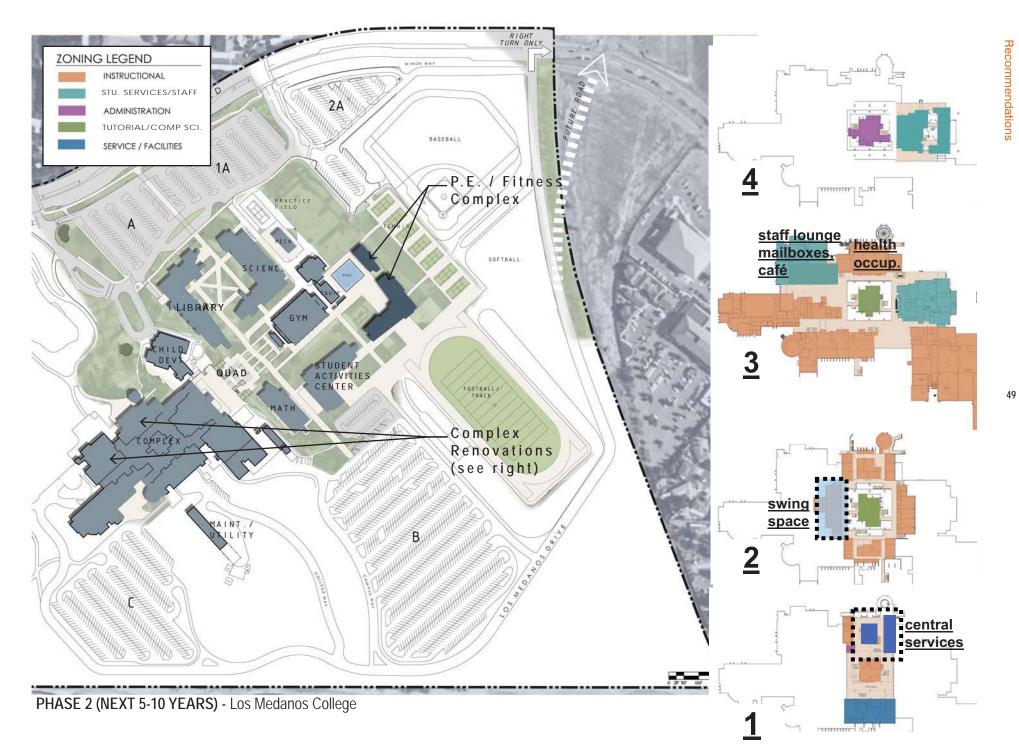
Graphics have been developed and are included to describe the preliminary thoughts regarding how the projects will be phased. Additional analysis and discussions will follow the completion of the Master Plan in order to develop a comprehensive Implementation Plan for the Facilities Master Plan.

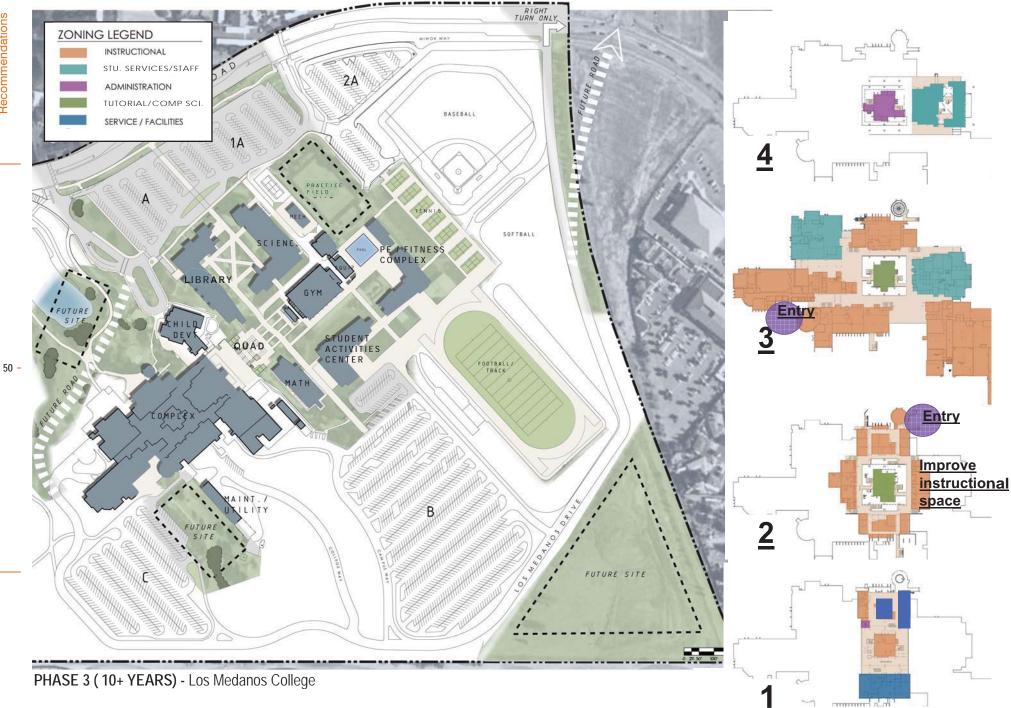
Four phases of development for both the new construction projects and the existing complex have been identified for the College as follows:

Current Phase Phase 1 - Next 3 to 5 years Phase 2 - Next 5 to 10 years Phase 3 - 10+ years









Planning Data



The 2007 Facilities Master Plan for Los Medanos College is part of the College's overall Master Plan and is a direct extension of the 2007 Educational Master Plan prepared by the College. The Educational Master Plan includes an environmental assessment, internal analysis, and program assessment. Comprehensive unit plans for each instructional, student services and administrative support area of the College were developed and forecasts for enrollment and instructional programs were prepared. This information serves as the foundation for the development of this Facilities Master Plan.

The Planning Data Section of this Facilities Master Plan expands on the information collected and analyzed in the Educational Master Plan and translates that information into quantifiable data that is used as the basis for developing recommendations for facilities.

PROCESS

The Planning Team worked closely with the College to collect the information, review the unit plans and analyze the projections for future growth rates in enrollment and instructional programs.

The information collected was used to develop a forecast of future facilities space needs to serve the current and projected programs for the College. The forecasted space needs are based on a series of standards established by the California Community Colleges Chancellor's Office (CCCCO). The standards are used by the CCCCO, the District and the College for developing the District Space Inventory and the Five-Year Construction Plan which are updated annually by the District.

ENROLLMENT AND WSCH FORECASTS

The Long Range Enrollment and Weekly Student Contact Hours (WSCH) Forecasts are issued by the Chancellor's Office, California Community Colleges each year and projects enrollment growth for the next 10 years. It includes historical data from the previous years and projects total enrollment and WSCH for the District using an average anticipated growth factor. These forecasts are then distributed to the college sites in the District and used as a basis for developing the Facilities Master Plan Recommendations. The base year used for this analysis (fall semester) is the 2005-2006 academic year.

The following tables summarize the enrollment and WSCH forecasts for Los Medanos College.

Enrollment - Current and Projected

YEAR	TOTAL HEADCOUNT	
2005 (base)	8,432	
2011 (projected)	10,068	
2017 (projected)	12,022	

WSCH - Current and Projected

YEAR	TOTAL WSCH	
2005 (base)	82,980	
2011 (projected)	99,082	
2017 (projected)	118,311	

PROJECTED SPACE NEEDS

Title 5 of the California Administrative Code prescribes a set of standards for the utilization (average use) and planning of most educational facilities in public community colleges. These standards, when applied to the total number of students served and the related Weekly Student Contact Hours (WSCH), result in the total capacity requirement for physical facilities expressed in assignable square feet (space available for use by occupants excluding circulation, restrooms, etc).

These standards were applied to the 2017 WSCH projections in order to generate the Instructional space needs for lecture and lab space at the College. In addition, formulas are applied to determine the campus-wide requirements for office/conference, library and instructional media and all other.

Los Medanos College

The following table summarizes the distribution of spaces on the main campus and indicates the difference to be addressed with the implementation of this Facilities Master Plan.

SPACE TYPE	CURRENT	PROJECTED	DIFFERENCE
	2006 Space Inventory (ASF)	2017 Need (ASF)	(ASF)
General Classroom	36,083	28,061	8,022
Dedicated Lab	81,582	140,402	-58,820
Office/Conference	35,321	35,097	224
Library	22,998	20,155	2,843
Instructional Media	5,358	9,077	-3,719
Support Services	88,740	87,598	1,142
TOTALS	270,082	320,290	-50,308

Summary of Spaces (Assignable Square Feet - ASF)

Note: A negative value in difference column indicates additional space required.

RECOMMENDATION FOR FACILITIES

Using the data summarized in this section, a series of development options were explored with the College and ultimately led to the recommendations described in this document. The options explored followed the guiding principles established during the planning process:

- Develop a long range plan for future development.
- Maximize existing "functional" space.
- Eliminate "non-functional" space.
- Right-size proposed new facilities to align with State Guidelines.
- Develop a guide to assist in decision making. - short term and long term
- Maximize local funding resources.
- · Position the College to receive potential State funding.

Pittsburg Campus

Recommendations for the main campus are included in the Recommendations section of this document. Options considered during the course of the planning process are included in the Appendix for reference.

Brentwood Outreach Center

The Brentwood Outreach effort has an ever increasing enrollment and is very successful. The District has submitted a Needs Assessment to the California Community Colleges State Chancellor's Office for "Recognized Center" status consideration for the Brentwood Center. That status would make the Brentwood Center eligible for State funding assistance.

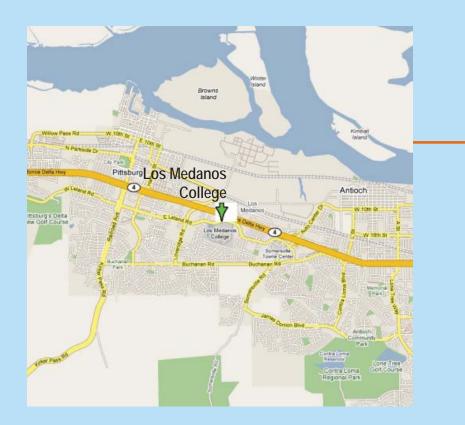
The District has secured a Fee Title to a land parcel for possible location of the Center and the College continues to review all opportunities for partnering and eventual location of the center in the most advantageous location within far East County.

Future Opportunities

The College has other potential opportunities to explore related to the future development of off-campus sites. The opportunity to acquire and develop an additional campus site at the Concord Naval Weapons Station should be explored to determine the feasibility, potential partnerships and resources required. Partnering between the Colleges of the District at such sites, to offer broad program offerings, could be more successful.

- 54 -

Existing Analysis



Los Medanos College is part of the Contra Costa Community College District and is located on a 120-acre site between the cities of Pittsburg and Antioch. The college is situated on a gently sloping incline, with a large reservoir basin and running trails.

The Existing Analysis phase of the planning process involved a study of the existing conditions on the campus in order to identify key planning issues. The information was obtained from discussions with the Planning Committee, interviews with college staff and campus tours.

Existing Campus



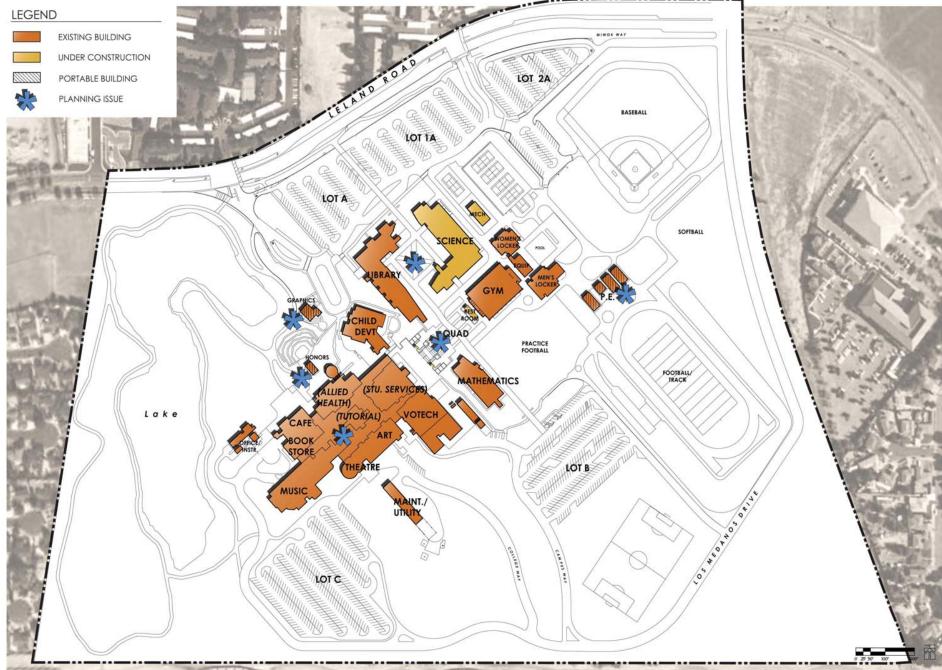


GENERAL COMMENTS

The following is a summary of the discussion with the Planning Committee:

- A number of functions are housed in portable facilities.
- The "center of campus" will be shifting with the completion of newly constructed faculties.

56 -



EXISTING CAMPUS - Los Medanos College

Existing Campus Circulation

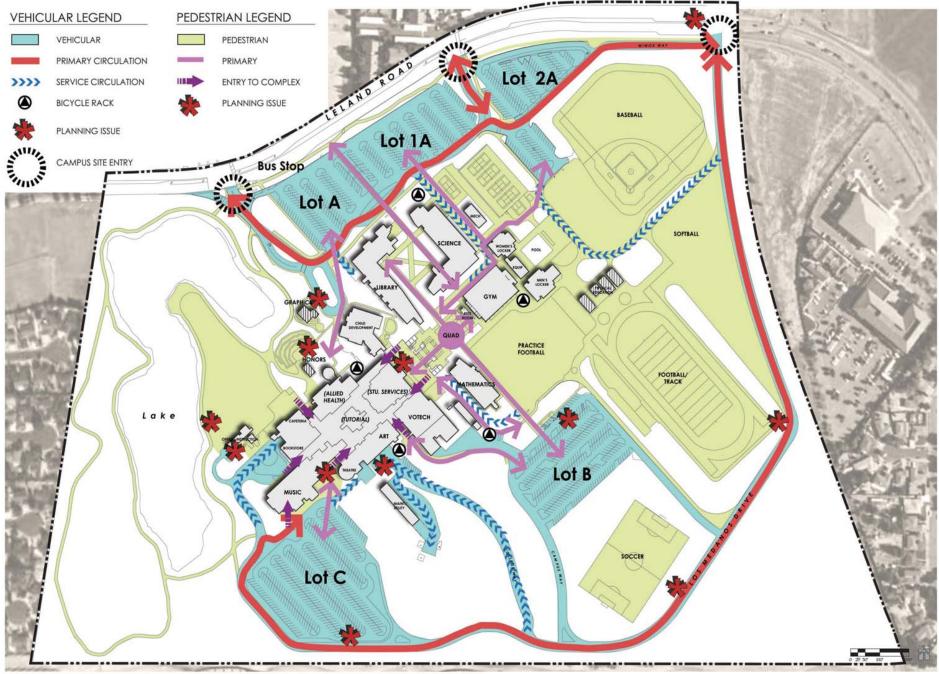




GENERAL COMMENTS

The following is a summary of the discussion with the Planning Committee:

- The left turn from Los Medanos Drive (partial loop road), out of the campus is difficult to navigate.
- Parallel parking along Los Medanos Drive is not desirable.
- Circulation through parking lot B is inefficient.
- Major entries to the campus complex are not welldefined and difficult to find.
- The M&O parking lot circulation is inefficient.
- The portable facility housing Graphics is inappropriate for the main college entry.
- There is a shortage of bicycle racks and bike access on campus. The south side of campus can be considered for a future bike trail access point, with additional racks to accommodate use.



EXISTING CAMPUS CIRCULATION - Los Medanos College

Existing Campus Zoning

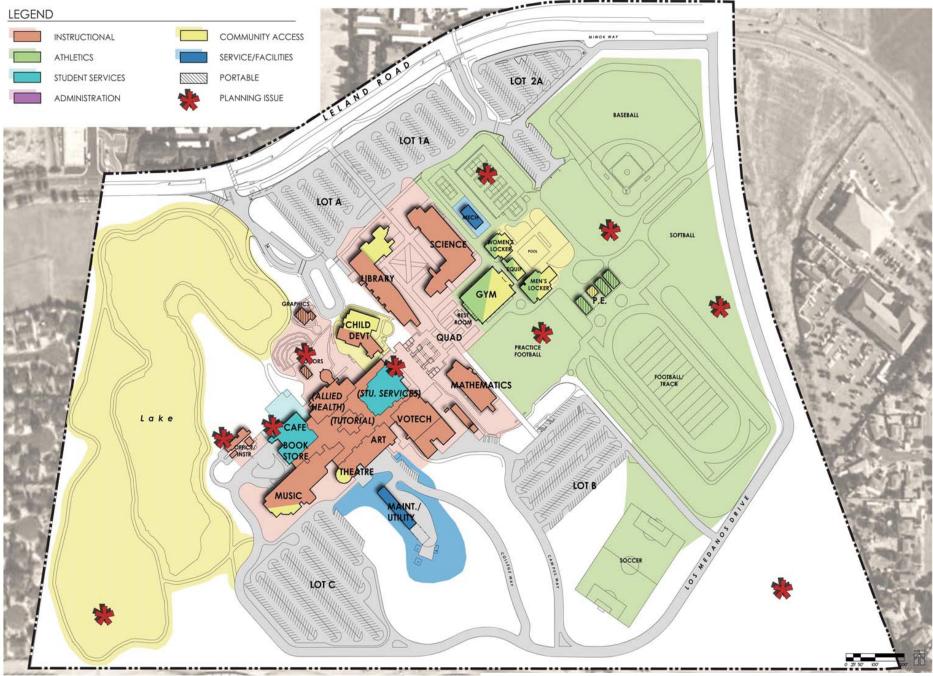




GENERAL COMMENTS

The following is a summary of the discussion with the Planning Committee:

- The Cafeteria & Bookstore will be more remote from the new center of the campus.
- The Office of Instruction is housed in a remote location with access issues.
- The Amphitheater is rarely used.
- The practice fields are under utilized in their current configuration. There is a great deal of wasted space that could be re-programmed for other uses.
- The Tennis Courts are in need of renovation. Potential consideration for a new location.
- The portable facility housing the Honors Program is undesirable for that purpose.
- The excess acerage in the southwest and southeast corners can be considered for possible future college, other public or private development.



EXISTING CAMPUS ZONING - Los Medanos College

Existing Complex Zoning / Circulation

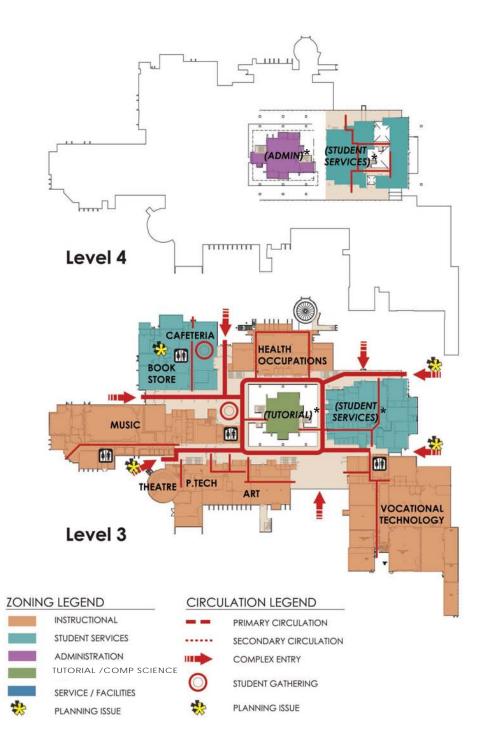


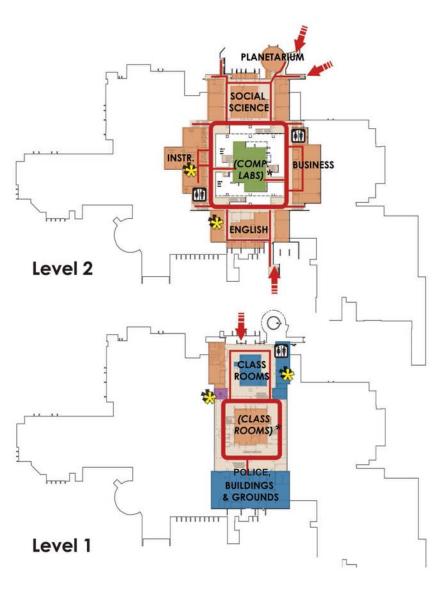


GENERAL COMMENTS

The following is a summary of the discussion with the Planning Committee:

- Entries to the campus complex lack clear visibility & signage.
- The Staff Lounge is in a remote location, far from the majority of faculty and staff.
- Some classrooms on multiple floors are too small and are awkwardly configured.
- The Bookstore & Cafeteria are undersized and there is currently no adjacent room to expand.
- The planned location for Student Services is in a central location, but requires a strong connection with new quad to welcome first-time visitors to the campus.
- Future plan for the administrative offices currently housed in the vicinity of room 402 on the 3rd level is needed.





* (LABELS IN ITALICS) INDICATE PROJECTS CURRENTLY PLANNED, OR KNOWN VARIABLES DURING THE PLANNING PROCESS. ALL OTHER LABELS INDICATE EXISTING CONDITION.



EXISTING COMPLEX CIRCULATION AND ZONING - Los Medanos College

Existing Analysis

- 64 -

Appendix





PLANNING DEVELOPMENT

During the planning process a series of options were developed and discussed with the Planning Committee for review and evaluation. The options were used to stimulate discussions that ultimately led to the development of the Los Medanos College 2007 Facilities Master Plan. This section includes illustrations of these options, and is included in order to explain to the college community what was considered and why it was not included or excluded.

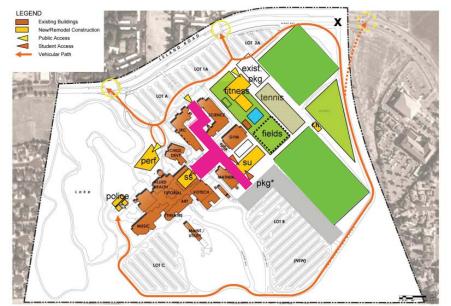
Planning Development



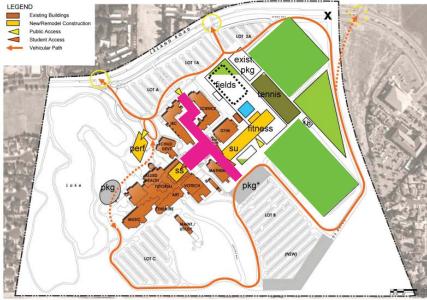


The following comments were part of the discussion for Options 1-4:

- The combination of Student Union and Fitness was well-liked by the planning committee.
- The location for Performing Arts by the lake at the front of the campus was preferred by the group.
- Connecting the loop road on campus to improve ingress and egress was desirable to some of the committee members.
- Placing a new building to the east of the new gateway, on the site of the existing tennis courts, would diminish the view from the east and the importance of these new facilities.
- Locating the police in the Office of Instruction, as shown in Option #1, seems too remote from the new campus center.
- Circulation through the parking lots need to be carefully controlled and eliminate conflicts between vehicles and pedestrians.



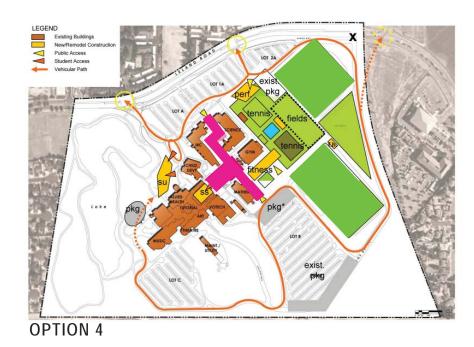
OPTION 1





ECEND Public Access Student Access Student Access Velicular Publi ular Publicula

OPTION 2



Appendix

Planning Development





Options 5-6:

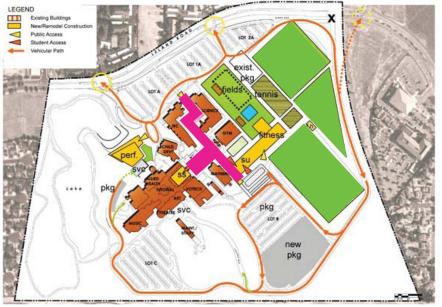
- The Student Union & Fitness is shown together in both Options.
- A portion of the lake is shown as filled in on both Options 5 and 6.
- The service access to the Performing Arts Center (PAC), shown on Option 5 is desirable.
- The connected road on Option 6 pulls the PAC too far from the college complex.
- The PAC must be located close to parking.
- The PAC could be located on the existing tennis courts, but it would be too remote from the college complex, music and other support spaces.
- A connector road would change the drop-off at the CDC. This needs to be explored further.
- The eastern access point to the campus will close by June of this year. The Master Plan should show the intersection as a "right turn only".
- In the future, the College might want both the connector road and the PAC, so the proposed locations should not preclude the other from occurring.

Options 7a-7b:

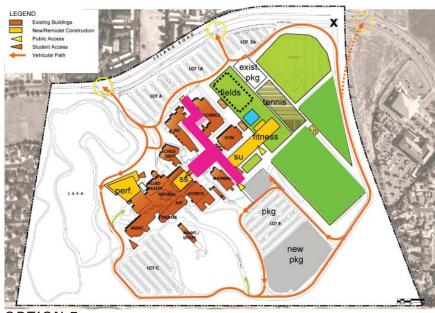
- The PAC is very close to the complex; it's a little tight.
- The addition blocks the view from the proposed staff lounge and terrace area.
- The addition needs to accommodate the exiting from the lowest level of the complex.
- Visibility towards the community is a positive.

Option 7b:

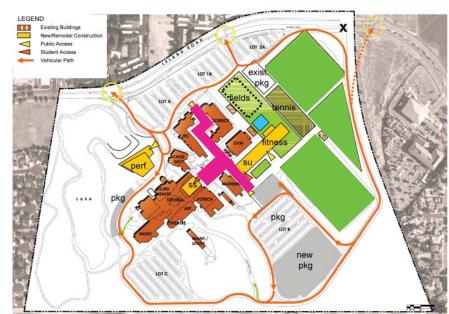
- Placing the PAC in the back takes advantage of Lot C and service access.
- Visibility to the community is poor.



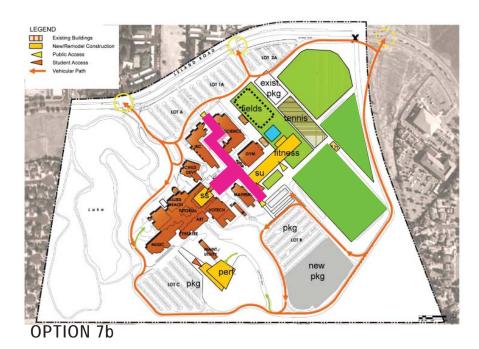




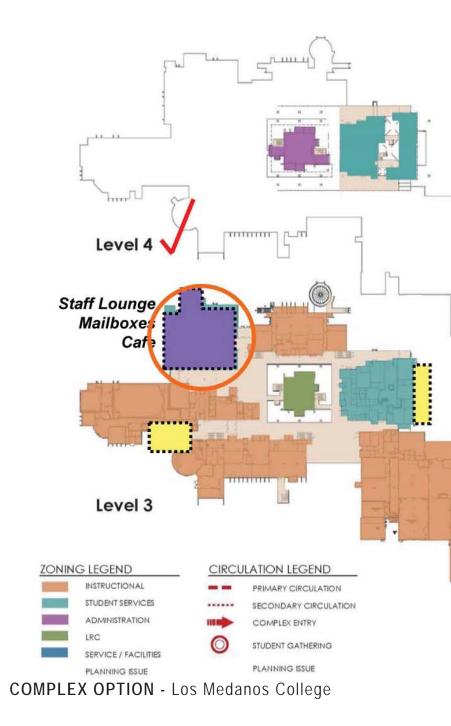
OPTION 7a

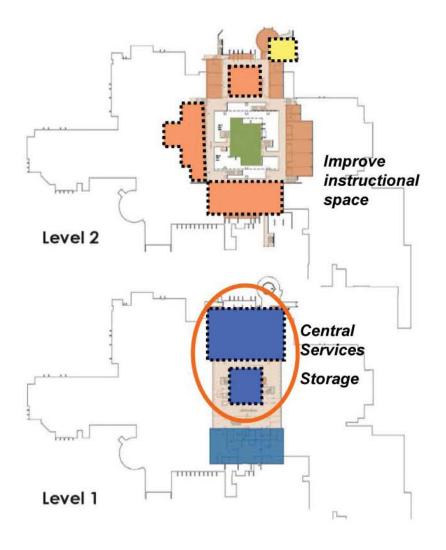


OPTION 6



Appendix





- 70 -

71

Los Medanos College 2007 Facilities Master Plan

- 72 -